Sefton Maritime Corridor Phasing Plan Feb 25 - March 25

Lane closure from 09:30 to 15:30 Monday to Friday

Dunnings Bridge Road RHS:

- Remove existing footpath and cycleway
- Drainage installation

- Lane closure from 09:30 to 15:30 Monday to Friday
- Dunnings Bridge Road LHS:
- Remove existing footpath and cycleway
- Drainage installation

Alaska Hoj

Dunnings Bridge Road

- Install new street light ducting
- Build new widened footpath and cycleway
- Replace existing street lighting

Storage space for site materials

Full Time Junction Closure

- Install new street light ducting
- Build new widened footpath and cycleway
- Replace existing street lighting

~h910.





CN 1680

A5036 Dunnings Bridge

FULL NIGHT CLOSURES

<u>03/03/25 - 08/03/25</u>


Road

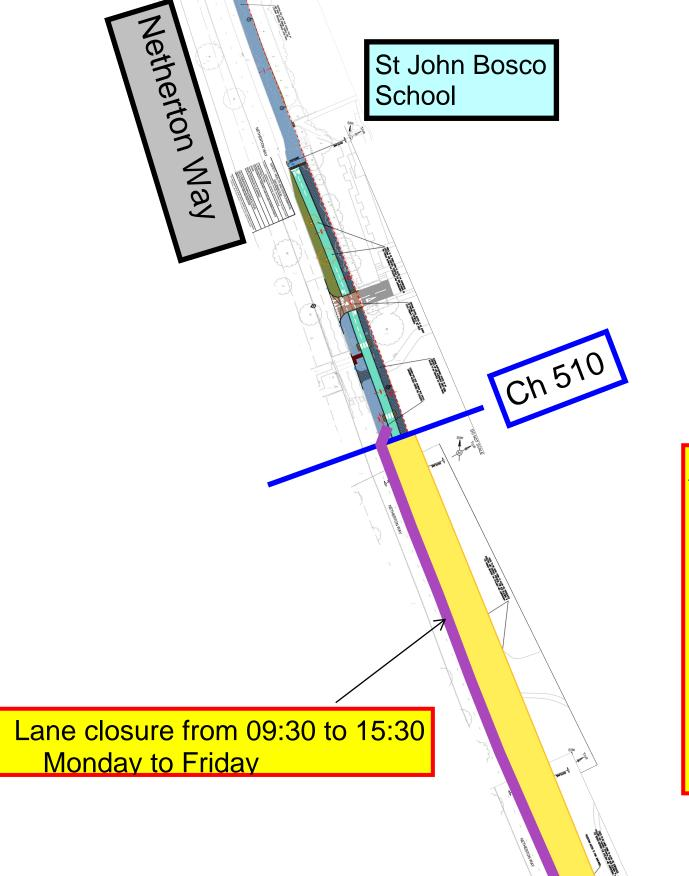
<u>21:30 - 05:30</u>

CN 1820

ane

Chigh





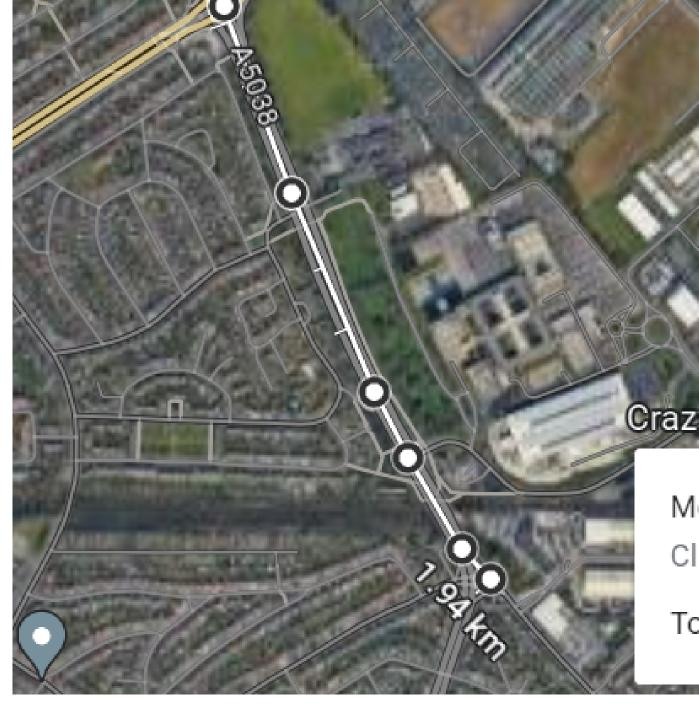
1Ch 716.



Ch 275

- Remove existing footpath and cycleway
- Install new street light ducting
- Build new widened footpath and cycleway
- Replace existing street lighting and install new, additional street lighting

tidle Roac



Crazy Town Aintree

Measure distance Click on the map to add to your path Total distance: 1.94 km (1.21 mi)

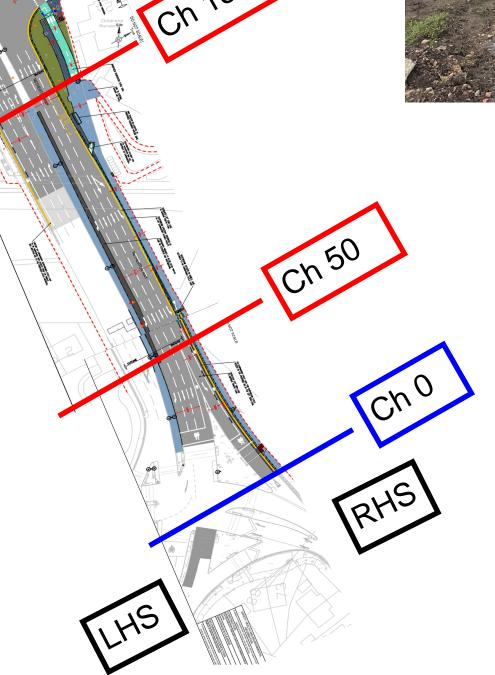
PureGym Aintree

Aintree Racecourse



- Traffic cones Work Area
- LAND & BOUNDARY KEY:
- EXISTING HIGHWAY BOUNDARY







PROPOSED CARRIAGEWAY CONSTRUCTION (ASPHALT CONCRETE FULL DEPTH CONSTRUCTION)
RE-SURFACED AC FOOTWAY (ASPHALT CONCRETE SURFACING, BINDER AND REGULATE)
NEW AC FOOTWAY (ASPHALT CONCRETE FULL DEPTH CONSTRUCTION)
NEW AC SEGREGATED CYCLEWAY (ASPHALT CONCRETE SURFACING, BINDER AND REGULATE)
NEW RAISED ENTRY TREATMENT (ASPHALT CONCRETE CONSTRUCTION)
SOFT LANDSCAPING (TOPSOIL AND GRASS SEED/POTENTIAL FOR PLANTING)
EARTHWORKS (1:3) - TOPSOIL AND GRASS SEED
EXISTING CARRIAGEWAY (NO WORKS PROPOSED)

RE-SURFACED CARRIAGEWAY (ASPHALT CONCRETE 100mm PLANE, INLAY AND REGULATE)

SURFACE FINISHES KEY:

PROPOSED HIGHWAY BOUNDARY