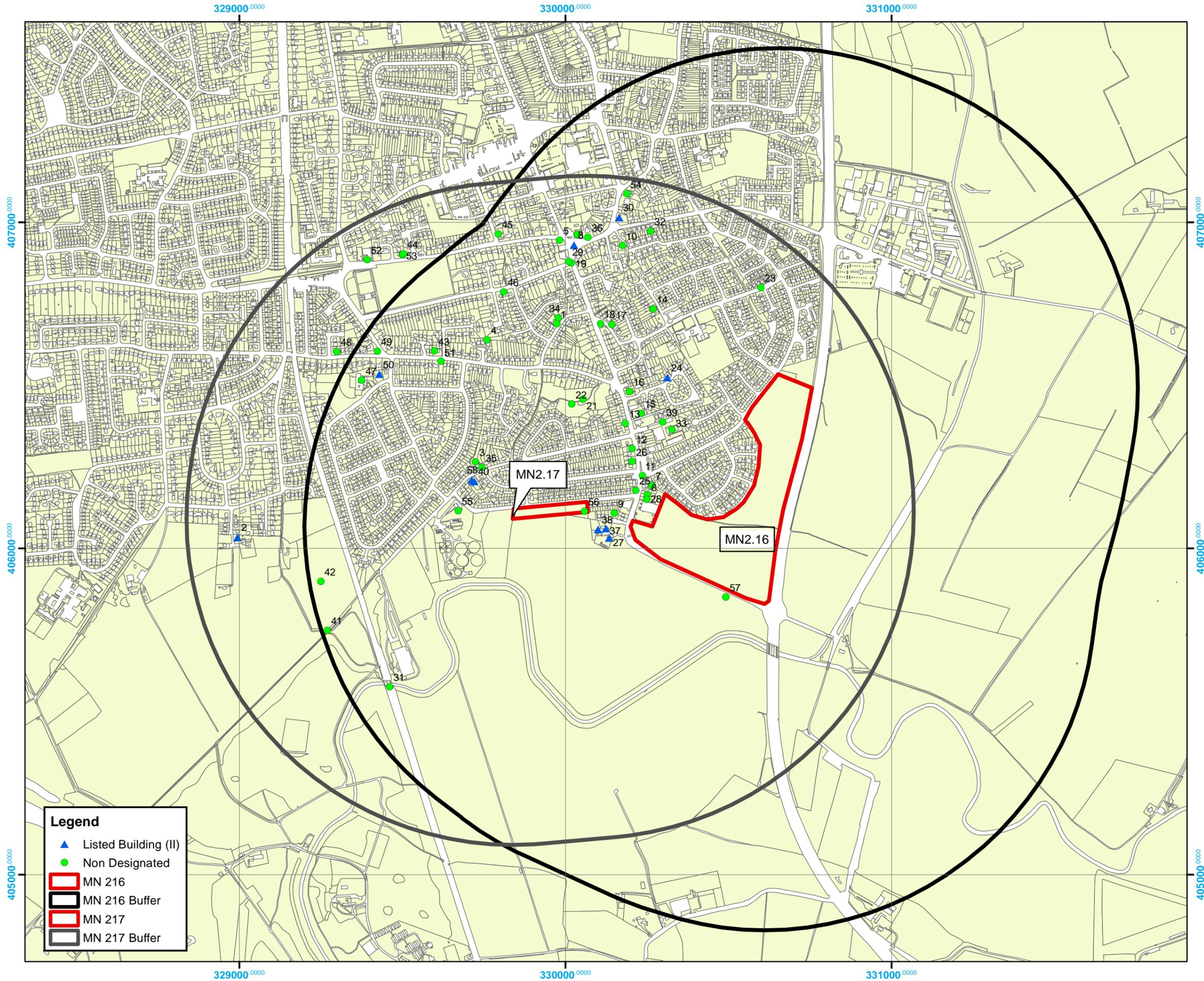
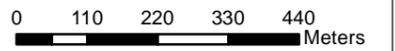


Figure
MN2.17 -1



Legend

- Listed Building (II)
- Non Designated
- MN 216
- MN 216 Buffer
- MN 217
- MN 217 Buffer



Mapping supplied by Sefton Metropolitan Borough Council

Project No.:	23211
Date:	12.10.2015
Scale at A3:	1:11,000



(c) AOC Archaeology 2015

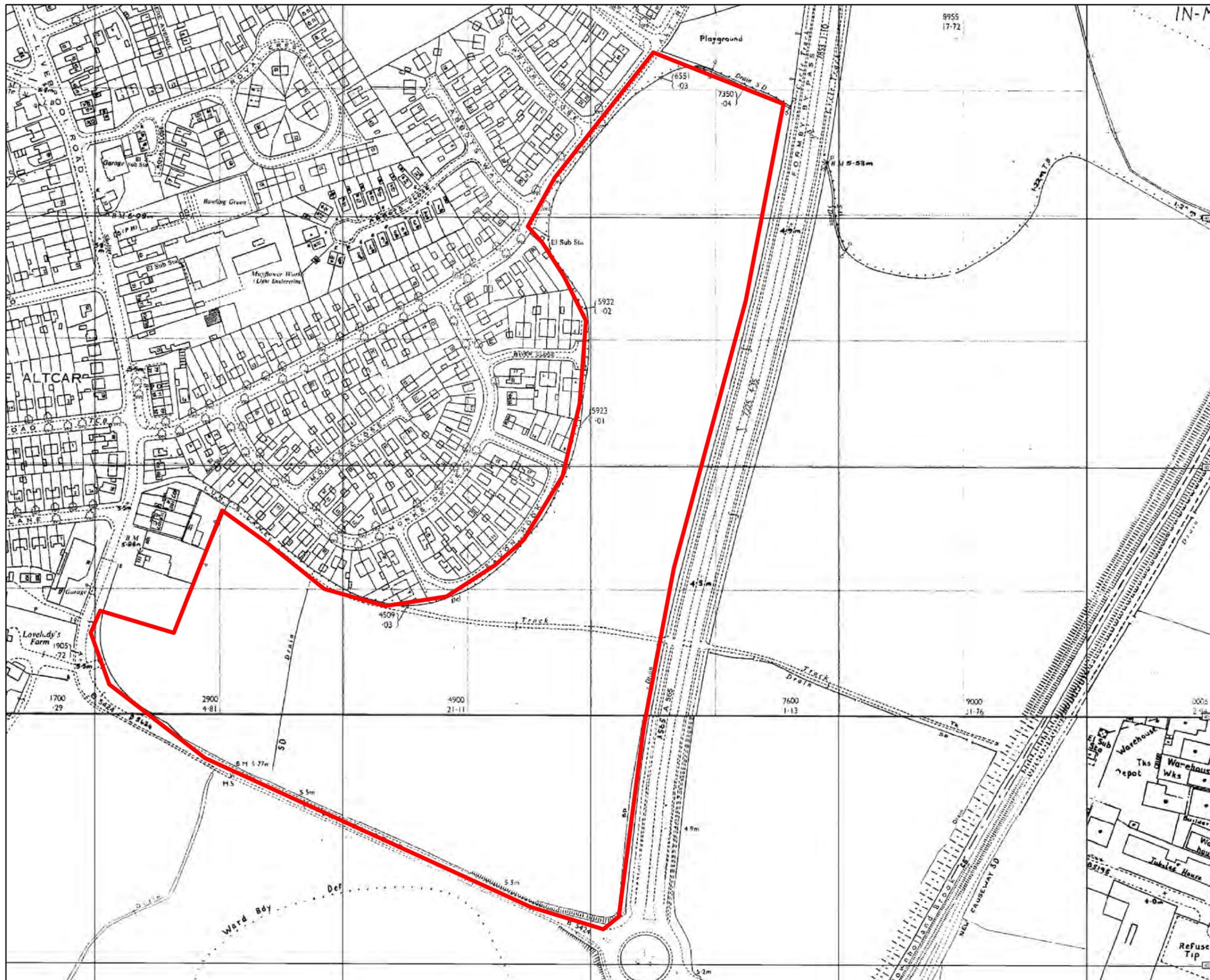



Figure MN 2.16 - 12:

1977-85
Ordnance Survey

Legend

 MN 2.16



Contains Ordnance Survey data
© Crown Copyright and database right [2015]
North
© Historic England [2015].
© Crown Copyright and database right [2015].
All rights reserved.
Ordnance Survey Licence number 100024900

Project No.:	23211
Date:	12.10.2015
Scale at A3:	1:3,000



(c) AOC Archaeology 2015

330000.0000



406000.0000

406000.0000

330000.0000

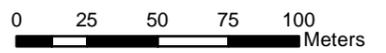
Figure MN 2.17 - 2:

1769
Altcar Estate Map

Approximate proposed
site allocation location

Legend

 MN 2.17



Reproduced from Lancaster Record Office DDM/14/20

Project No.:	23211
Date:	12.10.2015
Scale at A3:	1:2,500



(c) AOC Archaeology 2015




Figure MN2.17 - 3:

1778
Plan of Damaged
Land Adjoining
the River Alt

Approximate proposed
site allocation location

Legend

 MN2.17



Reproduced with the permission of
the Lancashire Record Office CSA44

Project No.:	23211
Date:	14.10.2015
Scale at A3:	1:5,000



(c) AOC Archaeology 2015

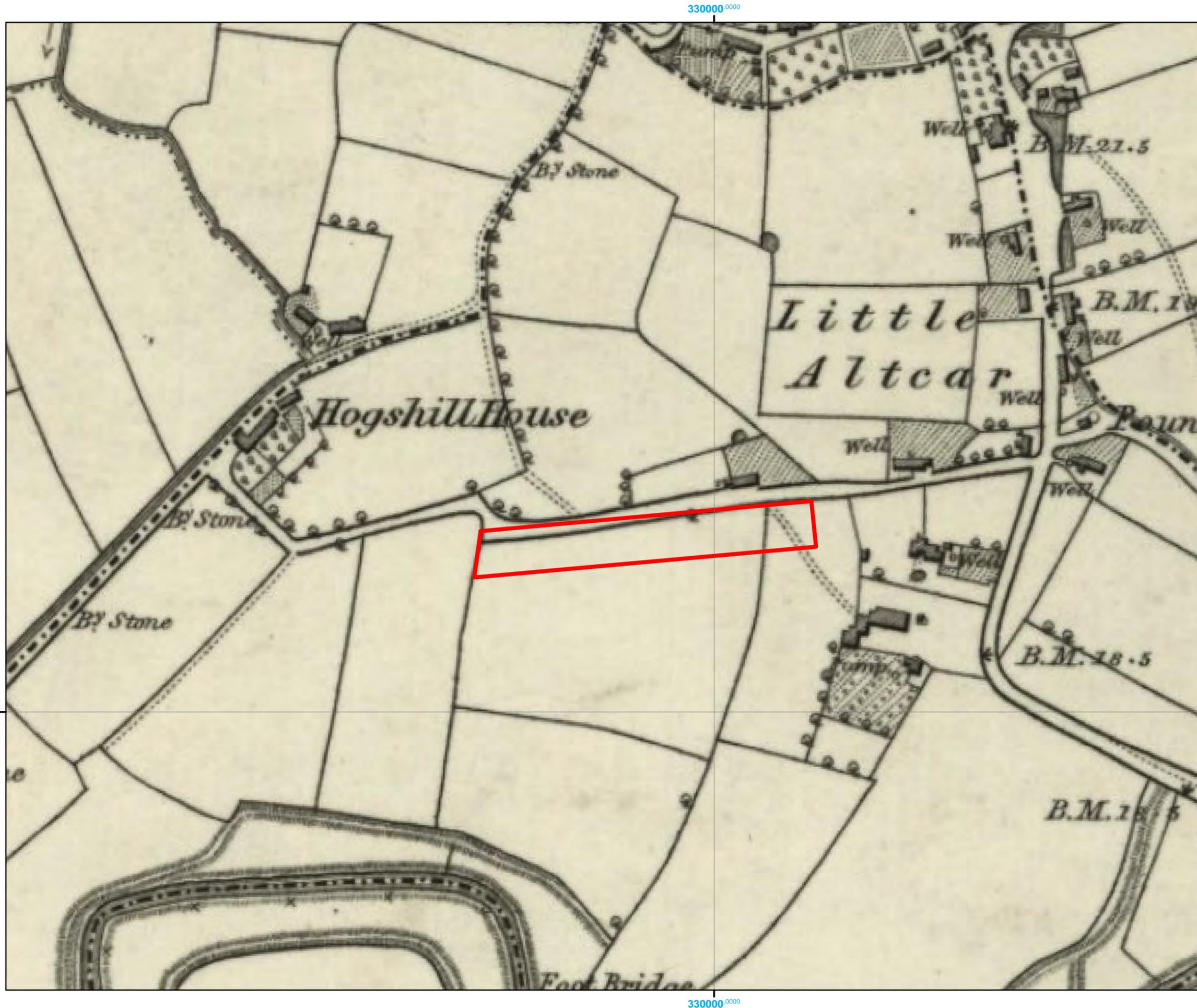
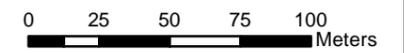


Figure MN2.17 - 5:
1845-6 First Edition
Ordnance Survey

Legend
 MN2.17



Reproduced with the kind permission of
the Trustees of the National Library of Scotland

Project No.:	23211
Date:	24.09.2015
Scale at A3:	1:2,500



(c) AOC Archaeology 2015

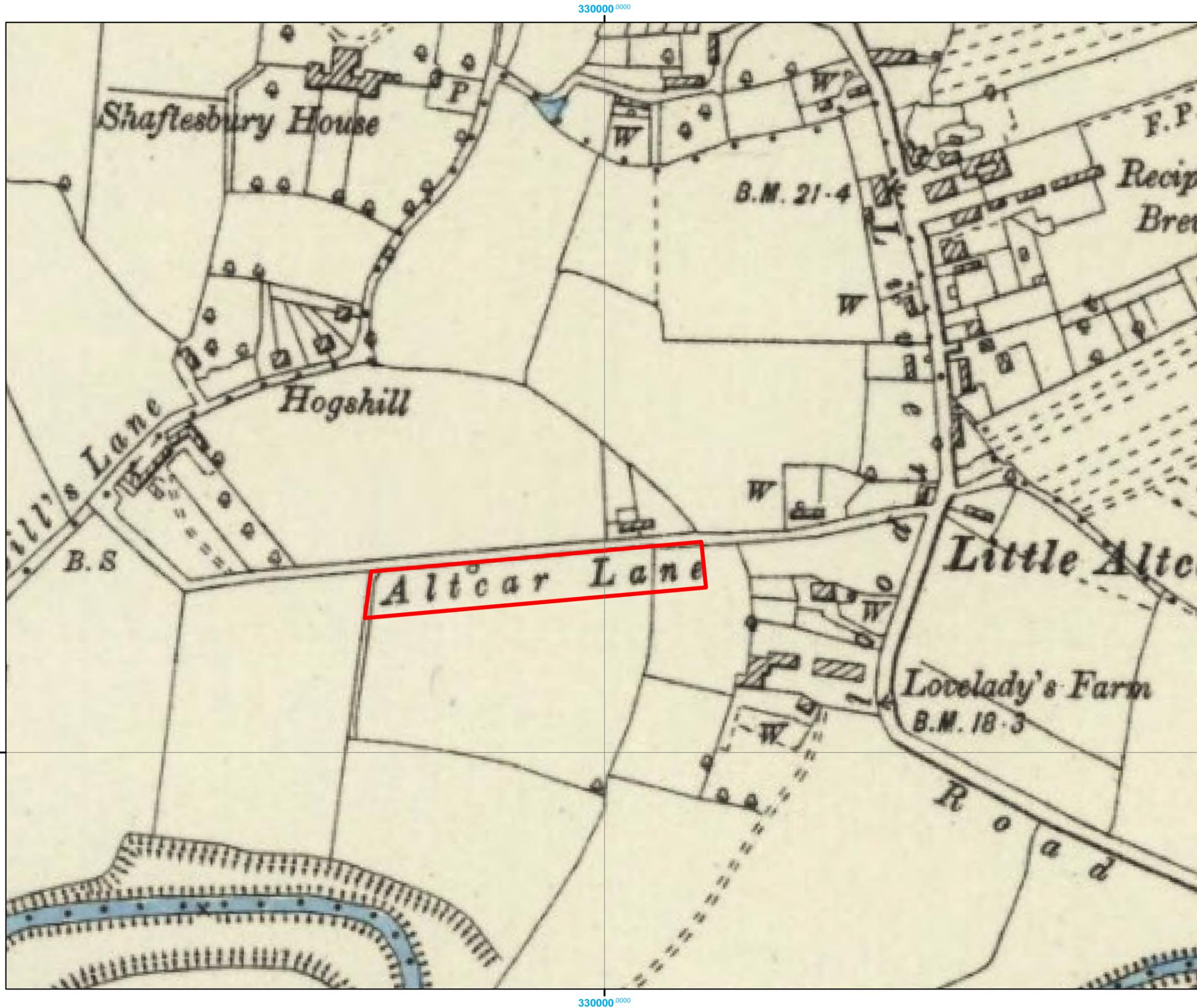


Figure MN 2.17 - 6:
1892 2nd Edition
Ordnance Survey

Legend
 MN 2.17



Reproduced with the kind permission of
the Trustees of the National Library of Scotland

Project No.:	23211
Date:	12.10.2015
Scale at A3:	1:2,500



(c) AOC Archaeology 2015

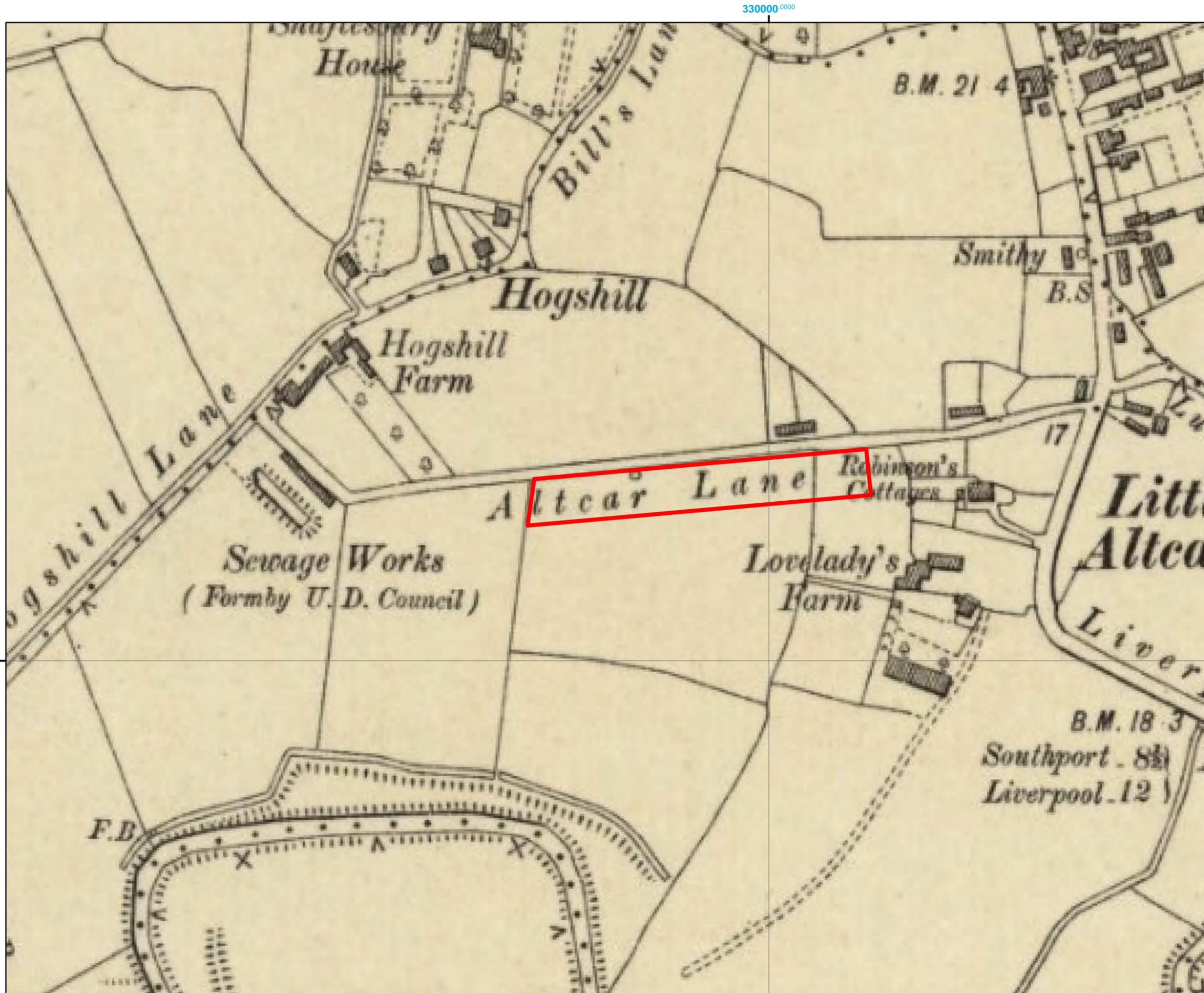


Figure MN 2.17 - 7:
1906
Ordnance Survey

Legend
 MN 2.17



Reproduced with the kind permission of
the Trustees of the National Library of Scotland

Project No.:	23211
Date:	12.10.2015
Scale at A3:	1:2,500



(c) AOC Archaeology 2015

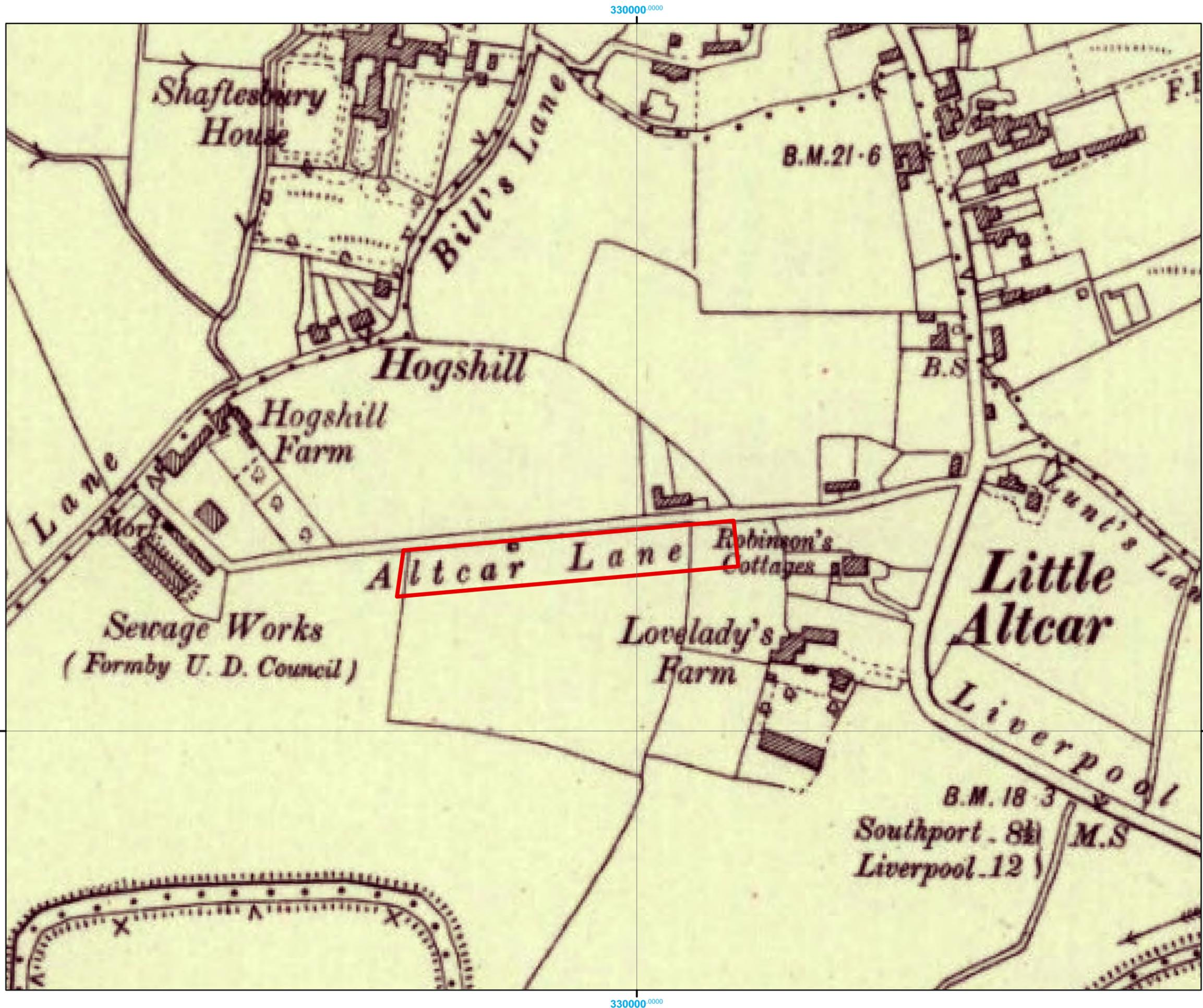
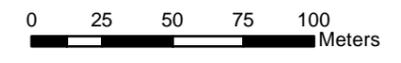


Figure MN2.17 - 8:
 1925-6
 (published c. 1934)
 Ordnance Survey

Legend
 MN2.17



Reproduced with the kind permission of
 the Trustees of the National Library of Scotland

Project No.:	23211
Date:	24.09.2015
Scale at A3:	1:2,500



(c) AOC Archaeology 2015

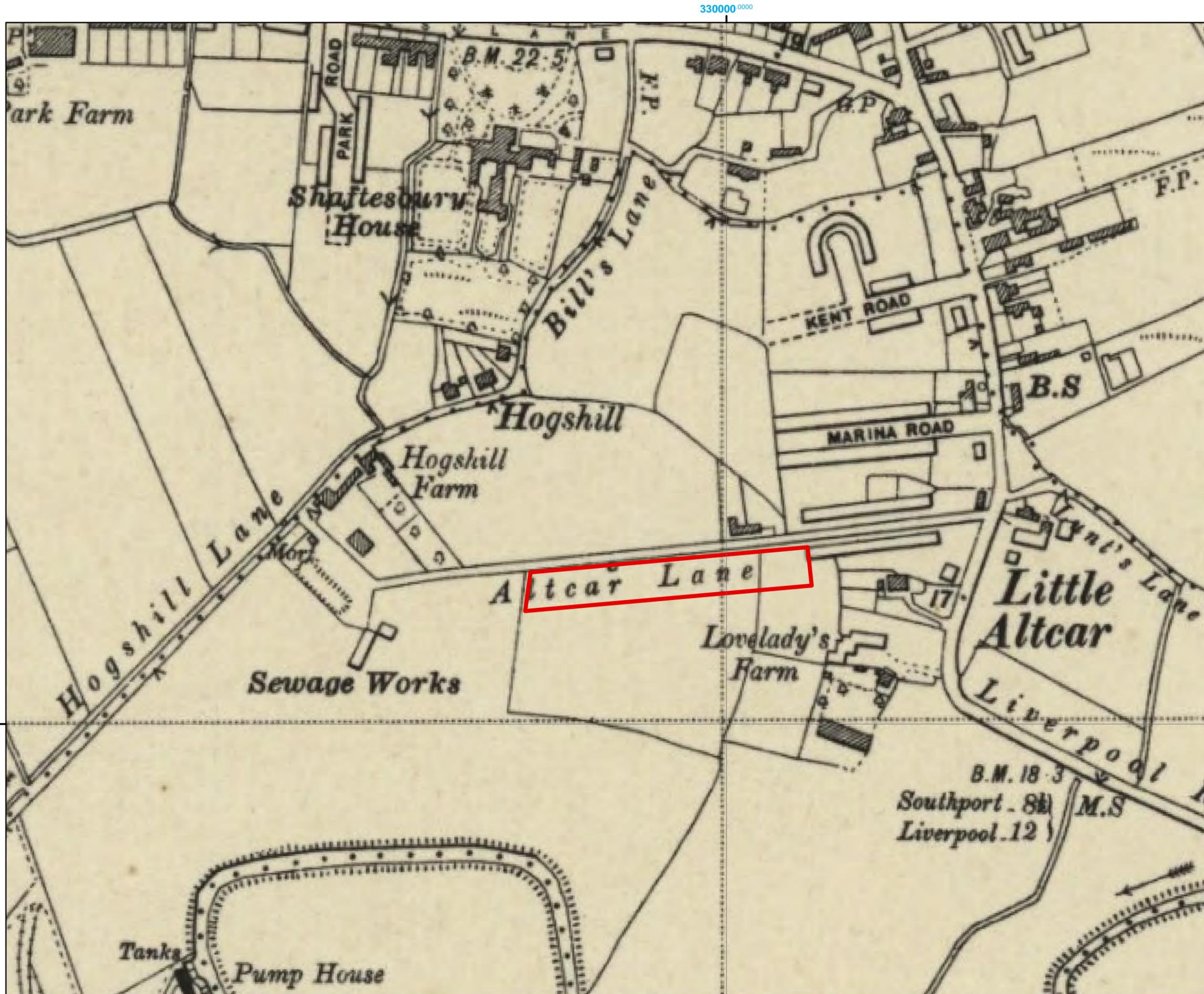



Figure MN 2.17 - 9:

1938
(published 1948)
Ordnance Survey

Legend

 MN 2.17



Reproduced with the kind permission of
the Trustees of the National Library of Scotland

Project No.:	23211
Date:	12.10.2015
Scale at A3:	1:3,000



(c) AOC Archaeology 2015

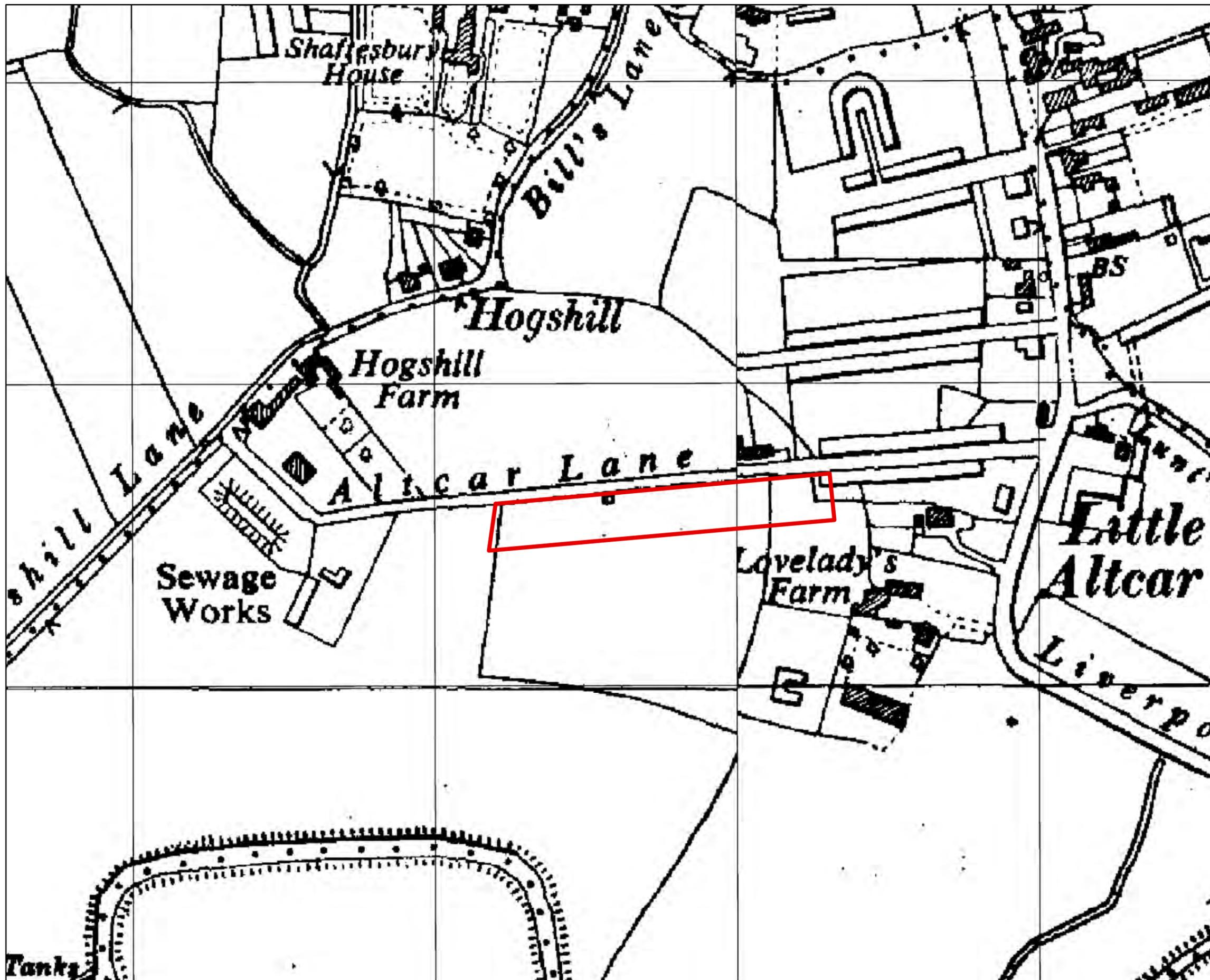


Figure MN 2.17 - 10:

1955
Ordnance Survey

Legend

 MN 2.17



Contains Ordnance Survey data
© Crown Copyright and database right [2015]
North
© Historic England [2015].
© Crown Copyright and database right [2015].
All rights reserved.
Ordnance Survey Licence number 100024900

Project No.:	23211
Date:	12.10.2015
Scale at A3:	1:2,500



(c) AOC Archaeology 2015

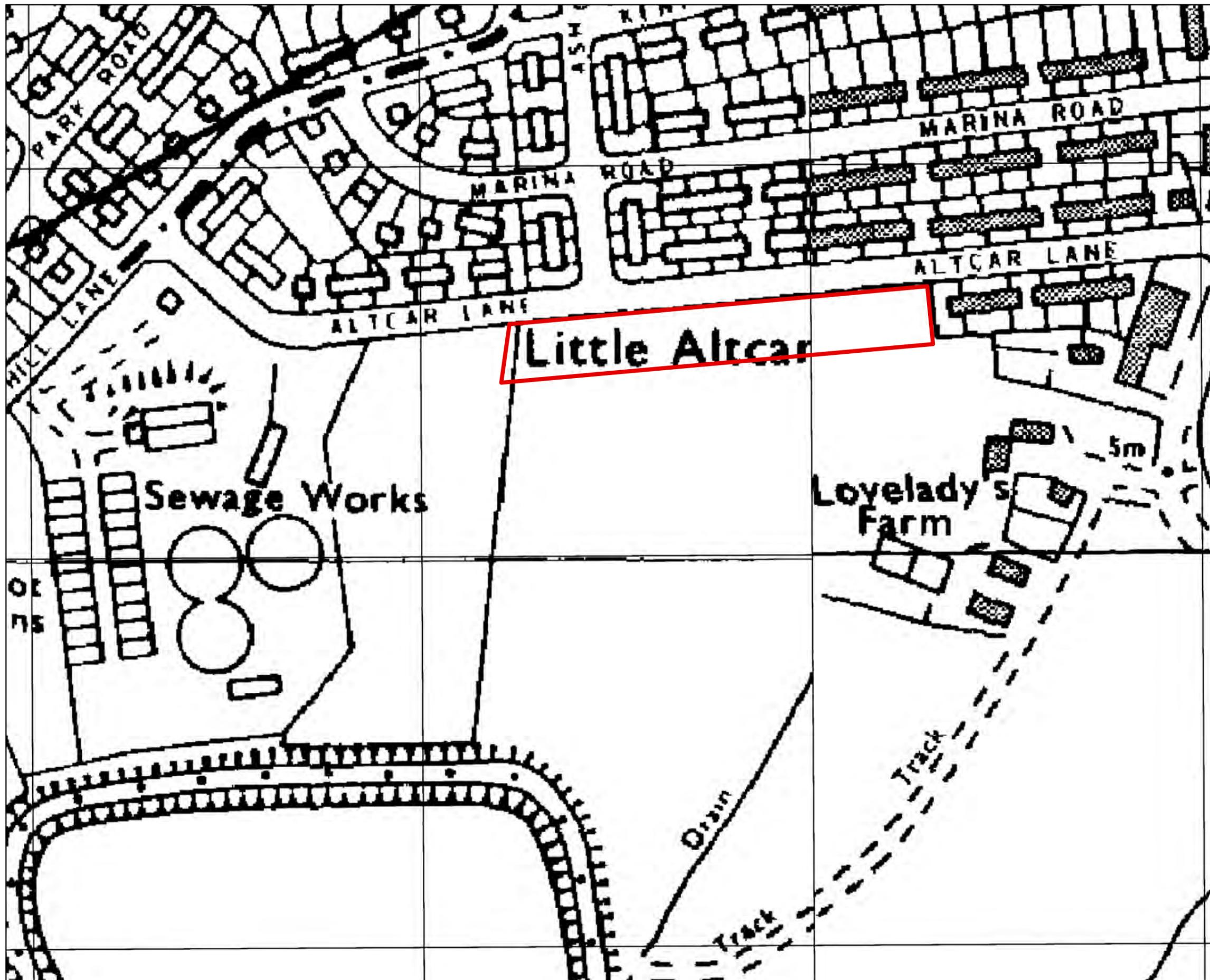



Figure MN 2.17 - 11:

1974
Ordnance Survey

Legend

 MN 2.17



Contains Ordnance Survey data
© Crown Copyright and database right [2015]
North
© Historic England [2015].
© Crown Copyright and database right [2015].
All rights reserved.
Ordnance Survey Licence number 100024900

Project No.:	23211
Date:	12.10.2015
Scale at A3:	1:2,000



(c) AOC Archaeology 2015

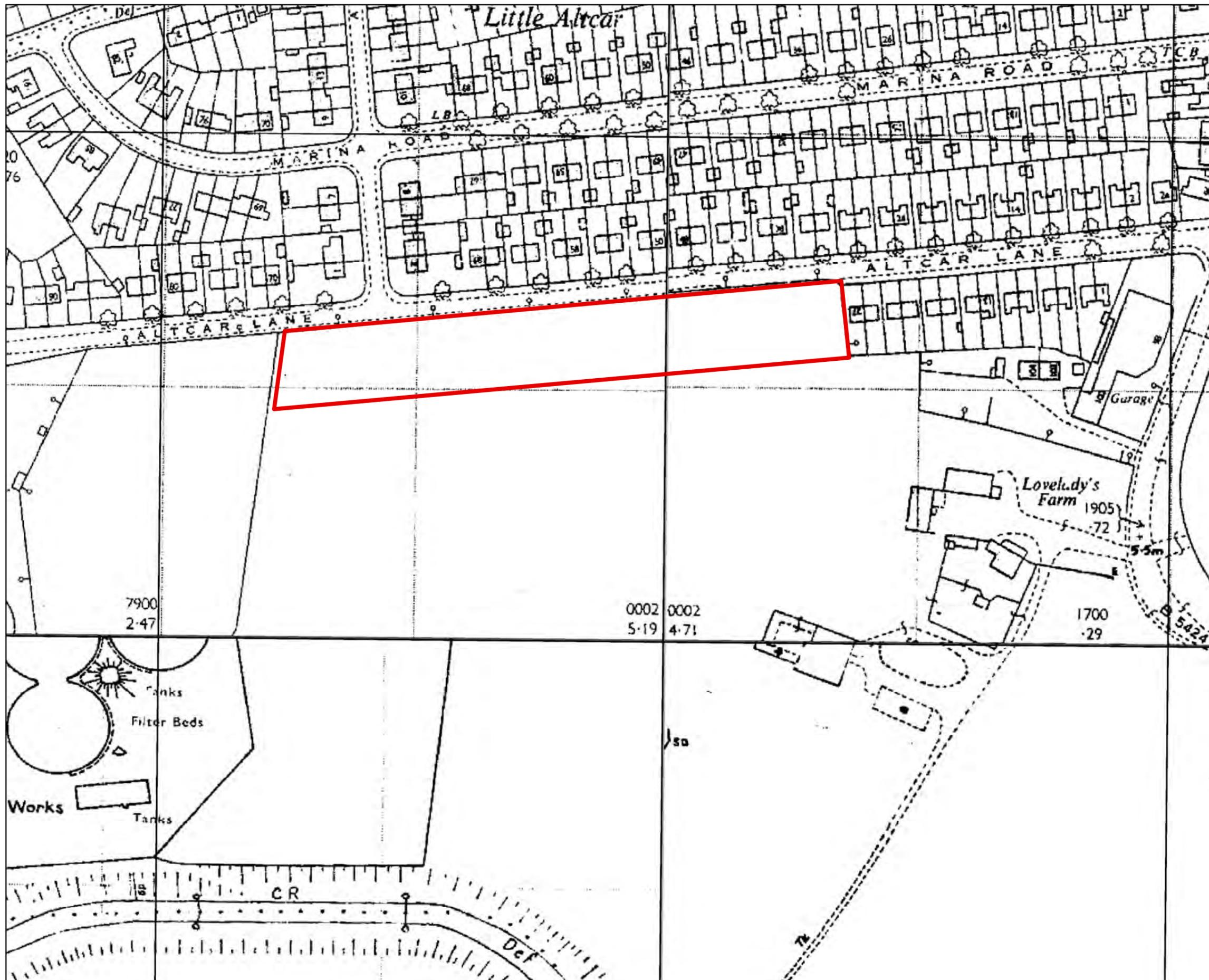


Figure MN 2.17 - 12:

1977-85
Ordnance Survey

Legend

 MN 2.17

0 10 20 30 40
Meters



Contains Ordnance Survey data
© Crown Copyright and database right [2015]
North
© Historic England [2015].
© Crown Copyright and database right [2015].
All rights reserved.
Ordnance Survey Licence number 100024900

Project No.:	23211
Date:	12.10.2015
Scale at A3:	1:1,500



(c) AOC Archaeology 2015

Appendix 6.3: MN2.16 & 17 Plates



Plate MN 2.16- 1 -180 degree view across the southern portion of MN 2.16 from West to East



Plate MN 2.16- 2- South west facing view from the eastern edge of MN 2.16 looking toward Lovelady's Farm, which is shielded by trees



Plate MN 2.16- 3- West view of the three listed buildings at Lovelady's Farm (Sites 27, 37 and 38)



Plate MN 2.17- 1- 180 degree view across MN 2.17 from West to East



Plate MN 2.17- 2-East facing view from MN 2.17 towards No 3 and 4, The Barns (Site 38)



Plate MN 2.17- 3- East facing view of the embankment in the south east corner of MN 2.17 (Site 56)



Plate MN 2.17- 4- West view of the three listed buildings at Lovelady's Farm (Sites 27, 37 and 38)